




















# Better forecast/warning tools and techniques Multi-Radar Multi-Sensor

Kenneth Howard, MRMS Program Manager, WRDD

























### Multi-Radar Multi-Sensor (MRMS)

is an science processing architecture that:

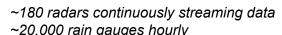
- Integrates radar, surface observations, satellite, lightning, and numerical weather prediction data into common reference grid
- Automatically generates complete seamless national 3D radar mosaic, storm attributes and multi-sensor quantitative precipitation estimates at high temporal and spatial resolution
- Serves as framework for advanced applications research and development for operations


Running operationally at NOAA/NCEP since 2014


#### **Operational Product Viewer:**

https://mrms.nssl.noaa.gov/gvs/product\_viewer/












## **MRMS Product Categories**



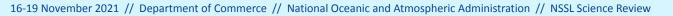


渗

想

寸

KS



## <u>浴</u> 1

# 1

KS





## The MRMS Development and R2O Teams at NSSL



For MRMS questions: <a href="mailto:mrms@noaa.gov">mrms@noaa.gov</a>
For More Information: <a href="https://mrms.nssl.noaa.gov/">https://mrms.nssl.noaa.gov/</a>

MRMS Program Manager: Kenneth Howard (kenneth.howard@noaa.gov) Precip and Hydro Teams -- Jian Zhang, JJ Severe Weather Teams -- Travis Smith, Gourley, Heather Grams, Race Clark, Steve Anthony Reinhart, Kristin Calhoun, Kiel Martinaitis, Steve Cocks, Lin Tang, Michael Ortega, Thea Sandmael, Brandon Smith, Simpson, Andrew Osborne, Humberto Jake Segall, Adrian Campbell, Rebecca Vergara-Arrieta, Wolfgang Hanft, Jackson Steeves, Claire Satrio Anthony Applied Computing Team -- Jeff Brogden, Karen Cooper, Carrie Langston, Robert **Transportation Team --** Heather Reeves, Andrew Rosenow, Shawn Handler, Daniel Toomey, Brian Kaney, Mike Taylor, Ami Arthur, Nathaniel Indik, Noah LaFon, Brent Tripp, Dana Tobin Kraninger

















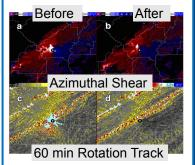




## **MRMS** Research and Development Priorities

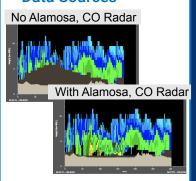


#### Operational Product Improvements



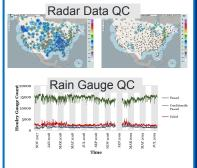
- Integration of new scientific advancements
- Modernization of software for improved efficiency/latency
- Updates based on user feedback on product performance

## Integration of New Data Sources



- New supplemental radar networks
- Satellite observations
- Emerging technologies

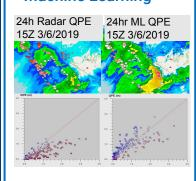
## Quality Control of Observations



#### Data Quality is critical step for all downstream products and uses

- Every new data source has unique QC challenges
- QC development is continuous

## Leveraging Machine Learning



- Rapidly advancing capabilities and tools available
- Opportunities for new solutions in all the other categories listed here















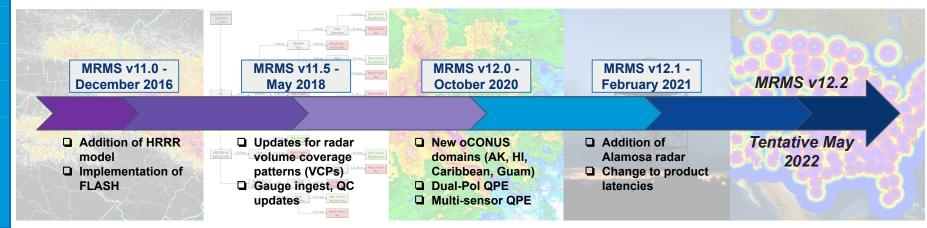


## **MRMS Operational Success**



- NSSL team works directly with the NWS National Centers for Environmental Prediction (NCEP) Central Operations staff on the operational implementation for the NWS, including on-site training and interactions
- NSSL built and maintains a real time MRMS system processing environment nearly identical to the NCEP system, in addition to a second real-time system in the Cloud

#### Notable MRMS Builds over the Past Five Years























## **MRMS Core Research Impacts**









#### Peer-Reviewed Publications from MRMS Team (2015-2021):

57 Lead Authored, 103 Co-Authored

#### Google Scholar Mentions (peer-reviewed journals, conference presentations):

"Multi-Radar Multi-Sensor" returns 1,070 papers





































Kenneth Howard

**Heather Grams** Steven Martinaitis

**Anthony Reinhart Jian Zhang** 







**Travis Smith** 



**Jeffrey Brogden** 



**Kristin Calhoun** 

# **Questions for the MRMS panel?**





## 渗







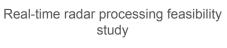






## **MRMS - Cloud Computing**

- NOAA/OAR priority to leverage cloud computing
- Successful implementation of MRMS on AWS
- Used in the testing and transition of MRMS updates to NWS since 2020
- Developmental version of MRMS running 24/7
  - 99% uptime since January 2021
  - Costs competitive with on-prem hardware
- Web display and research tools migrated
- Innovating how NSSL does research
- Support from NOAA partners

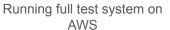


2015 2017

Demonstration of MRMS historical runs



NOAA Cloud Strategy






CLOUD

Released: February 2021

COMPUTING

STRATEGY





30-day initial operational test and V12 transitioned to NWS from AWS





2018

## 乲

## 割













## **Alignment with NOAA and OAR Goals**



#### NOAA R&D Vision Areas 2020-2026

OAR Strategic Goals		Vision Area 1: Reducing societal impacts from hazardous weather and other phenomena	Vision Area 2: Sustainable use and stewardship of ocean/coastal resources	Vision Area 3: Robust and effective research, development, and transition enterprise
Goal 3: Make Forecasts Better	<b>3.1</b> Develop interdisciplinary Earth system models	М	MRMS serves as a key data	
	3.2 Tools and Processes to forecast high-impact weather and water events	as ve	resimilation input and a rerification resource for revelopment of atmospheric and	
	3.3 Transition science that meets users' current and future needs	hy	/drologic forecast systems	<b>✓</b>
Goal 4: Drive Innovative Science	<b>4.1</b> Reinforce a culture of innovation and adaptability		//RMS is a platform for rapid ntegration of new observations	
	<b>4.2</b> Invest in high-risk, high-reward science	wi su	ith a proven track record of accessful transitions of new	
	<b>4.3</b> Accelerate the delivery of mission-ready, next-gen science		cience into operational nvironments	<b>√</b>



## MRMS Research-to-Operations Strategy



**Objective:** Accelerate delivery of latest science and high quality software into operational environments

#### **Deliver the Latest Science**

Integrate and fully leverage all existing and emerging observing systems, datasets, and technology to optimize MRMS performance

### **Deliver High-Quality Software**

- Work with NWS to plan and schedule R2O release cycles
- Embrace proven industry best practices for software development
- Long-term planning and coordination with operational partners
- Remaining flexible to capitalize on new remote sensing opportunities and new science

